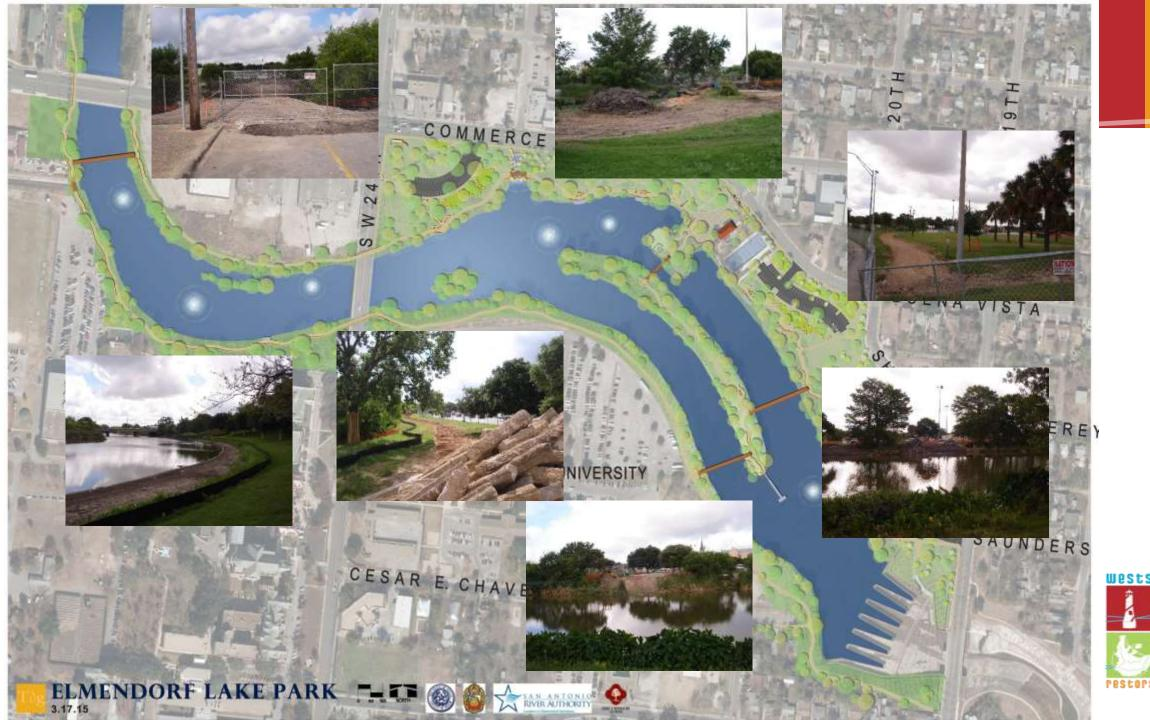
Westside Creeks Restoration Oversight Committee Meeting



Status Report on Westside Creeks' Improvements Projects

Tuesday, June 9, 2015





Vestside creeks



2015 Sales Tax Initiatiave





- \$80m in proposed sales tax funding
- Add to existing greenway land and trails
 - Expansions and Connectivity for City-wide circle
 - Neighborhood Connections along Tributaries
- Incorporate watershed protections (where feasible)









Project Update

- 47 miles of trail completed to date
- 15 miles of trail under construction
- Approximately 23 miles in development
- Over 1275 acres of Creekways Property acquired to date





WSC Linear Creekway Tr

Full Funding

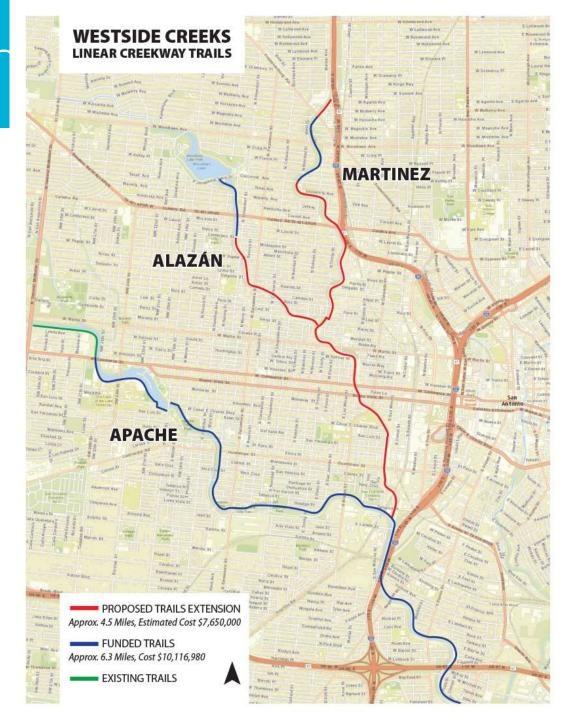
- Apache/San Pedro Creeks
 - South Segment
 - North Segment

Partial Funding

- Alazan Creek
- Martinez Creek

Estimated Need

• \$7,650,000 (4.5 miles)



Martinez Creek



Fredericksburg Rd.



Woodlawn (upstream)



Woodlawn (downstream)



Cincinnati (upstream)



Apache/San Pedro Creeks

Project Limits

Cassiano Park to San Antonio River (3.5 miles)

Timetable

June 2015 – March 2016



You're Invited!

Apache/San Pedro Linear Creekways Trail Groundbreaking Ceremony

Amistad Park **1600 Tampico Street** San Antonio, Texas 78207 June 16, 2015 10:30 a.m.







Your Monthly Update for the Westside Creeks Restoration Construction Progress

Construction at the Elmendorf Lake Park and the Apache, San Pedro, Alazan, and Martínez Creek Linear Trails is underway! This monthly newsletter will keep you up-to-date on all the construction progress occurring with these exciting projects.

Visit WestsideCreeks.com

Elmendorf Lake Park Improvements Project

Despite the rain, mobilization efforts are progressing. Fencing has been placed around the park. Trees and their root zones are being protected with orange fencing, silt fencing is being installed to prevent sediment from washing into the lake during construction and some demolition of sidewalks is



construction and some demolition of sidewalks is occurring in anticipation of upcoming grading work. Preparation for the future bridge piers is ongoing.

More Information

Alazan Creekway Trail

Following completion of the Martinez Creek Trail, construction will begin on the Alazan Creek Trail. This trail begins at the Woodlawn Lake Casting Pond on Josephine Tobin and extends approximately half a mile to Lombrano. This added amenity provides for safe pedestrian passage underneath Waverly and Culebra Streets. The trail also creates a connection between Woodlawn Lake Park and West End Park. Trail construction is estimated to be complete in January 2016.

More Information

Martinez Creekway Trail

Mobilization of the project is underway and silt fencing is going up to help prevent sediment from entering the creek during construction. The trail will extend approximately half a mile from Fredericksburg Road to Cincinnati. Upon completion, the trail will provide connections to the VIA Metropolitan Primo bus line serving the Medical Center and Downtown. Along Cincinnati, a striped bike lane connects to Woodlawn Lake Park and onto St. Mary's University. Completion of the trail is estimated in January 2016.

More Information

Apache/San Pedro Creekways Trail

Pre-construction meetings on the Apache/San Pedro Creekways Trail from Cassiano Park located at Zarazamora and Potosi Streets to the confluence of the San Antonio River near Conception Park are occurring. Mobilization is expected to begin in June. The trail is approximately three and half miles in length connecting San Antonio's west side community to Downtown through the trail system along the San Antonio River. This system will provide connections from west San Antonio to Brackenridge Park, Downtown, and the historic Missions. Construction is estimated to be complete in March 2016.

June Community Events

Since Elmendorf Lake Park is currently closed for improvements, see below for a list of community events for June at surrounding parks and facilities!

Monthly Updates

San Anto Cultural Arts: http://www.sananto.org/calendar.html June 4: 49th Mural Unveiling- Irving Middle School June 15-25: Summer Workshops 1pm-5pm

Guadalupe Cultural Arts: http://www.guadalupeculturalarts.org/calendar-of-events/ June 5 @ 6 p.m. - 9 p.m.: Exhibition Opening: Mel Casas June 12 @ 8:00 p.m. - June 14 @ 5:00 p.m.: Pisando Fuerte: A Flamenco Journey June 15: Guadalupe Academy Summer Semester Begins June 15 - June 17: José Torres-Tama: Performance Art Workshop June 15 @ 8:30 a.m. - 5:00 p.m.: 2015 Kids' Summer Camp (Session I) begins

Woodlawn Theater: http://woodlawntheatre.org/events-calendar June 26 @ 7:30 p.m. - 9:30 p.m.: Showing Mary Poppins



For more information, please contact Bridget Hinze at bridgeth@sara-tx.org or (210) 302-3257.

- Beginning of month
- Brief Narrative
- Progress Photos
- Community Events

www.westsidecreeks.com



CREEKS IMPROVEMENTS PROJECT WESTSIDE CREEKS OVERSIGHT COMMITTEE MEETING JUNE 9, 2015

R

10 144

ED)

A COMMUNITY LECTURE

ROBERT HAMMOND

A COMMUNITY LECTURE

ROBERT HAMMOND





May 30, 2015

- **Desired Outcomes:**
- Present the 40% design concepts
- Gather ideas from public on project implementation, recreational uses and the integration of art and culture
- Introduce the online survey



Outreach

- Direct mail ¼ mile radius
 Print & online media
 Chambers & other civic organizations
 Email databases
 Social Modia
- Social Media
- Electronic messaging signs



You're invited!

Please attend a presentation and open house to view the updated designs and hear a status report on the San Pedro Creek Improvements Project.

Sexar County and the San Antonia River Au honity, in couperation with the City of San Antonia, will have this appoint if y for the community to engage with the project team and provide ideas on project molementation, recreational uses, and the integration of an and culture into the project design.

- Son Republic sell improvements Protect will
- destates add miliga au
 exitation emissional valutatione
- cyliaine natual rabitational ward augury ensata ne the disek as a medituradin park.




Saturday, May 30, 2015 9:00 a.m. - 11:00 a.m.

* IDEATION St. Hany's Calible Crush Hell 16 9 St. Tues Steet, Str. Aren u. 75204

Registration and references and at 1000 dam. Received set sectors for to more information to coll (210-302/3257 or en all more efforts to get



SAN AN ONCO RIVER ALTHORITY



Attendance

90 members of the public
 City Councilmember
 Shirley Gonzalez, District 5
 Rivard Report & Time
 Warner Cable




Overview

- Presentation on flood control elements, design elements, and historical features
- ♣Q&A
- Open House
- Online Survey
- First Impressions





✤9 surveys completed at the presentation & open house 113 completed total No Spanish surveys completed



Next Steps

- May 2015 Coordinate and reconcile anticipated costs, project phasing, construction contracting
- ✤ July 2015 70% Design Deliverable
- August 2015 City of San Antonio action to convey parcels and reuse water to project
- August 2015 Secure Needed Property
- February 2016 Final Design
- ✤ May 2016 Start Construction
- May 2018 Complete significant section for 300th Anniversary

CREEKS IMPROVEMENTS PROJECT WESTSIDE CREEKS OVERSIGHT COMMITTEE MEETING JUNE 9, 2015

R

10 144

ED)